

# WILLINGHAM CORRIDOR STUDY


Public Meeting November 17, 2021





# **TODAY'S MEETING**

- Event Time: **6:00pm 8:00pm**
- Your microphone has been muted to avoid any background noise.
- Please use the **Chat Box** to submit your **project specific** questions or comments.
- We will address as many questions/comments submitted as time will allow.
- Your input is welcomed. Please participate in the **POLLS** (if watching via the Zoom platform).
- Tonight's meeting is being recorded and will be posted on the project webpage.
- For additional information on The Willingham Corridor Improvement Study visit, <u>https://www.eastpointcity.org/planning-</u> <u>community-development/willingham-corridor/</u>.



# **TODAY'S MEETING**

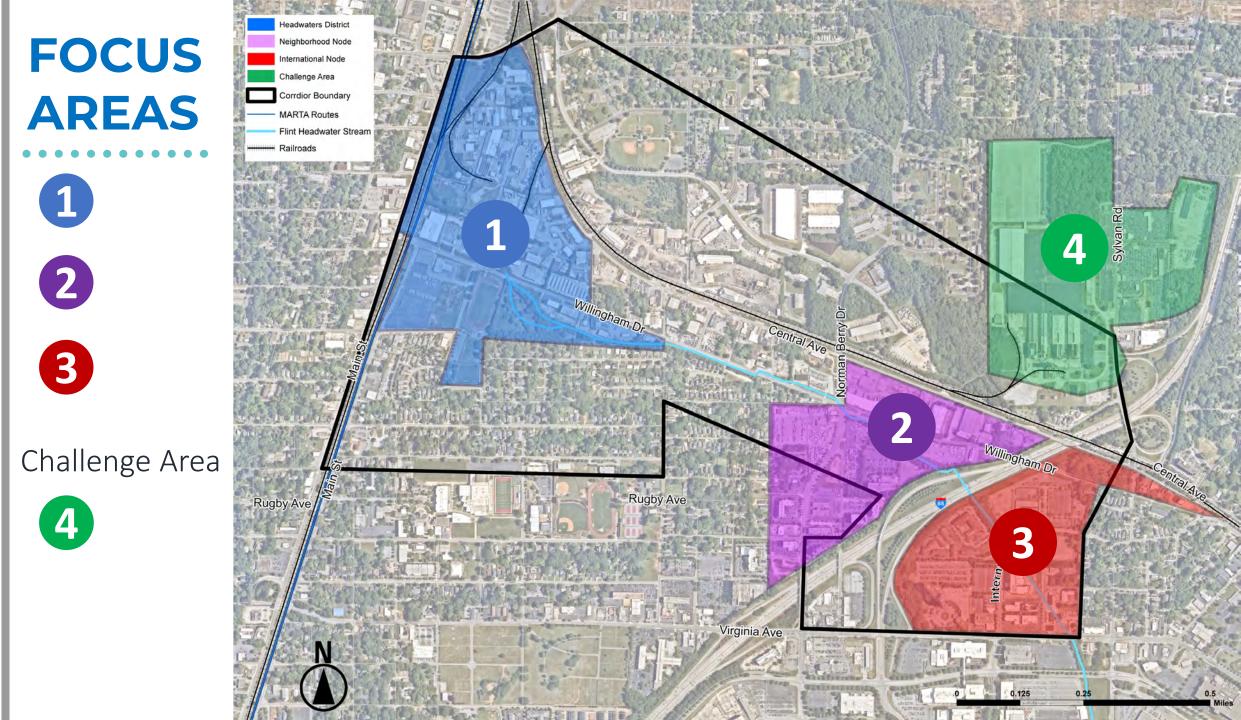
Agenda

- Welcome
- Recap of the Process
- Draft Catalytic Sites
- Draft Trail and Greenspace Recommendations
- Draft Transportation Projects and Ideas
- Implementation Discussion



## **RECAP OF THE PROCESS**

- Study funded by:
  - Atlanta Regional Commission
  - Cities of East Point, College Park and Hapeville
  - Aerotropolis Atlanta Alliance
- May 2021 through December 2021
  - Kick-off and Corridor Tour
  - Public Survey
  - Stakeholder Committee Meetings
  - Stakeholder Interviews
  - Public Meetings
- Final Draft Plan December



# Flint River and Headwaters Trail







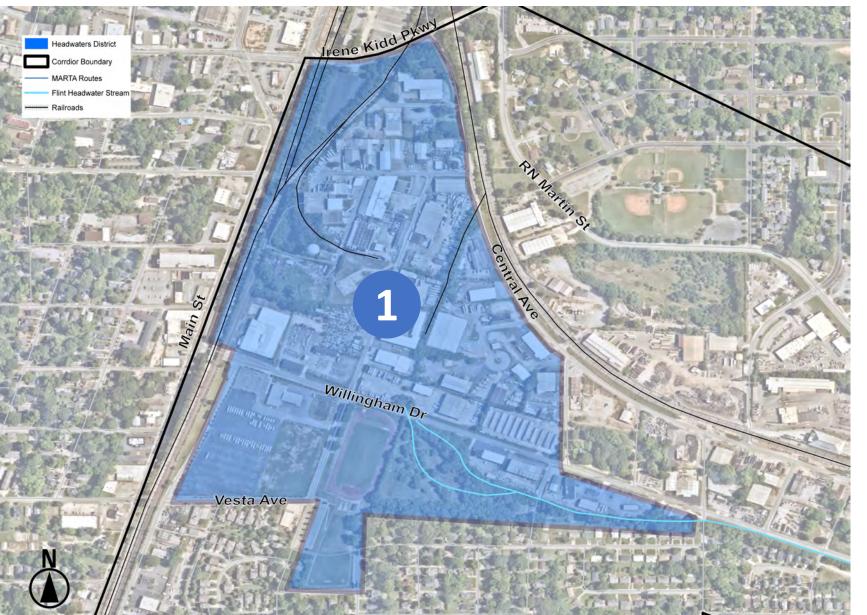
Headwaters District



Neighborhood Node

International Node

#### Draft Catalytic Sites Headwaters District



Existing:

- Located between key roadways
- Limited pass-by traffic
- Predominately industrial Smaller parcels
- Some industrial buildings have unique character
- Located near Downtown
   East Point and MARTA
   station
- Woodward facilities
- Possible location of the Flint River spring
- Headwaters Nature Preserve



#### Draft Catalytic Sites Headwaters District



- EOOD TRUCK
- ELEX OFFICE



HEADWATERS TRAIL



Centered on Headwaters Nature Preserve and Headwaters Hub

WILLINGHAM CORRIDOR

- Headwaters Hub
  - Brewery
  - Commercial Kitchens
  - Artisan Workspace
  - Makerspace
  - Flexible Office
  - Community event space
- Food truck park and commissary
  - Southside food truck hub
- Gateway to/from Main Street
- Nexus of future path connections
- Connections to MARTA stations
- Pop-up Restaurant/Retail
- MARTA bridge and wall mural
- Potential future greenspace
- Additional development sites

### Draft Catalytic Sites Headwaters District (Examples)





Food Truck Plaza



Festival Space



Nature Center



Flexible "Creative" Office



Small-scale or Pop-up Retail




Brewery

### Draft Catalytic Sites Headwaters District (Examples)





MARTA Bridge Mural in Decatur



"Reflection Tunnel"

### Draft Catalytic Sites Headwaters District





Existing:

- Former Clarus building
- Vacant industrial building
- Adjacent to MARTA bridge
- Located at gateway
- Located close to Headwaters Nature Preserve

### Draft Catalytic Sites Headwaters District

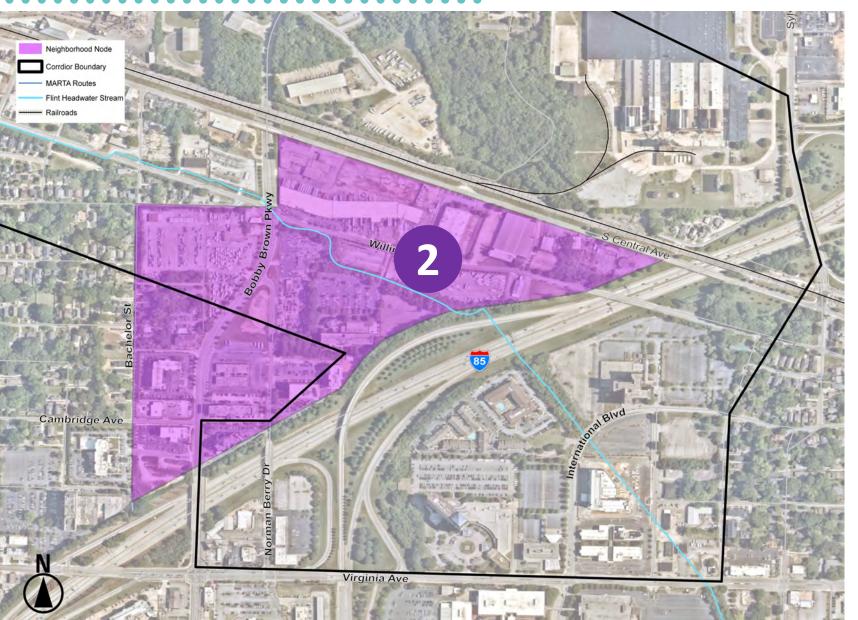




Reimagined:

- Center for creatives and entrepreneurs
- Flexible "creative" office space
- Makerspace and artisan workshops
- Brewery and mini food hall
- Community meeting space
- Art gallery
- Headwaters Trail
- Adjoins and opens onto proposed Food truck Park and Commissary
- MARTA bridge and wall mural

#### Draft Catalytic Sites Neighborhood Node





#### Existing:

- Located near key roadways
- Adjacent to I-85
- Hotel and commercial uses
- Surface parking lots
  Heavy industrial to the north
- Existing uses not conducive to residential development
- High visibility
- Strong airport hotel market
- Several large development sites

#### Draft Catalytic Sites Neighborhood Node





- Intersection of:
  - Willingham Drive and Bobby Brown Parkway
  - Headwaters Trail and Norman Berry Trail
- Transition from west to east height and use
- Residential and limited retail (west)
- Single-family detached, Townhomes, Multifamily

- Hotel and commercial (east)
- Trail and greenspace as key feature "Green Boulevard"
- Stormwater and amenity Celebrate the Flint!
- New roadway connection
- Density allows for greenspace

### Draft Catalytic Sites Neighborhood Node (Examples)





Traditional Townhomes



For Lease Condominiums



Trail Oriented Development



Modern Townhomes



Trail Oriented Development



For Lease Condominiums

#### Draft Catalytic Sites International Node



WILLINGHAM CORRIDOR

#### Existing:

- Located near key roadways
- Adjacent to I-85
- Located near Virginia Ave
- Adjacent to Downtown Hapeville
- North of Delta Air Lines HQ
- North of ATL Airport
- Strong airport hotel market
- Large development sites
- Bourgeoning office market
- Development activity already underway

#### Draft Catalytic Sites International Node

- Centered on:
  - International Blvd, Lang Ave, Elkins St, and Virginia Ave
- Create walkable mixed-use district
- Transition from west to east height and use
- Hotel, office and commercial (west)
- Residential (east)
  - Multifamily and townhomes
- District parking deck office and residential
- New road connection(s) from Willingham
  - Relieve cut through traffic
- Improved/expanded Flint River greenspace
- Celebrate the Flint!
  - Parks, planting and pavement
  - New development organized around the Flint
- Parking deck and density allows for greenspace



#### Draft Catalytic Sites International Node (Examples)







Office



Traditional Townhomes



For Lease Condominiums





**Pavement Treatment** 



**Pavement Treatment** 

#### Flint River and Headwaters Trail Headwaters Trail





















### Draft Greenspace Recommendations Headwaters Trail



- Likely possible along north side of Willingham
- Western and Eastern segments may be most feasible
- Central segments will require partnership with property owners
- Follow right-of-way, property lines and stream corridor
- New bicycle and pedestrian bridge across I-85
- Critical Connection
  - Main Street, Headwaters Creative Hub, Headwaters Nature Preserve

#### Draft Transportation Projects and Ideas Headwaters Trail







WILLINGHAM CORRIDOR

### Draft Greenspace Recommendations Headwaters Nature Preserve





- Catalytic project
- Complete planning and implementation
- Critical trail connections
- Potential expansion
- Nature Center
  - "Front Door" or "Store Front" for the Flint River
  - Flint River (Metro ATL to South Georgia)
  - Urban ecology, urban waterways
  - Partner with Woodward Academy, area schools
  - Community center/meeting space




Example Nature Center

# Draft Transportation Projects and Ideas WILLINGHAM CORRIDOR Headwaters Trail East Point PATH Extension Redevelopment (requires Trail easement) Greenspace Greenspace with stormwater retention Catalytic Site

### Draft Greenspace Recommendations Pocket Greenspaces and Stormwater Parks





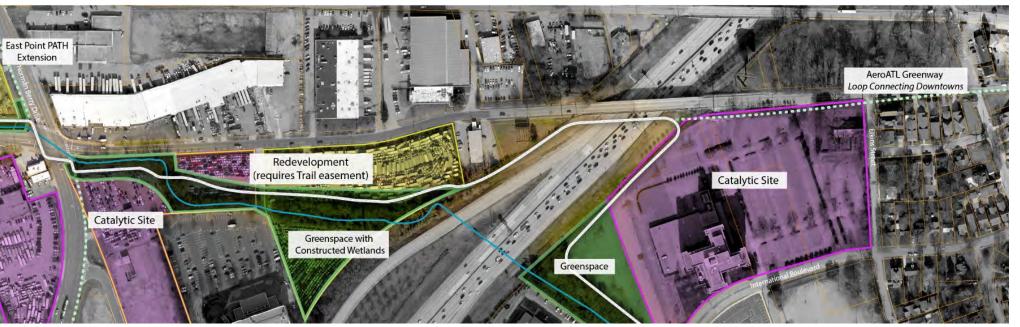




- Take advantage of daylit portions of the Flint to celebrate and enhance the watershed
- Stormwater safety/support redevelopment
- Provide amenities
- Public and private ownership requires partnerships
- Georgia Power substation (decommission TBD)
- Mixed-use node redevelopment


#### Draft Transportation Projects and Ideas Headwaters Trail







### Draft Catalytic Sites Neighborhood Node Trail and Greenspace






- Creekside Trail-Oriented Development
- Low-Impact
   Development (LID)
   within and adjacent
   to Headwater of the
   Flint River Floodplain
- Demonstration
   Stormwater/
   Floodplain Park with
   Lookout Tower

### Draft Catalytic Sites Neighborhood Node Trail and Greenspace






#### Draft Catalytic Sites Neighborhood Node Trail and Greenspace





- Existing, fenced parking lots
- Creek hidden behind barbed/ razor-wire fencing and exotic/ invasive plants

#### Draft Catalytic Sites Neighborhood Node Greenspace



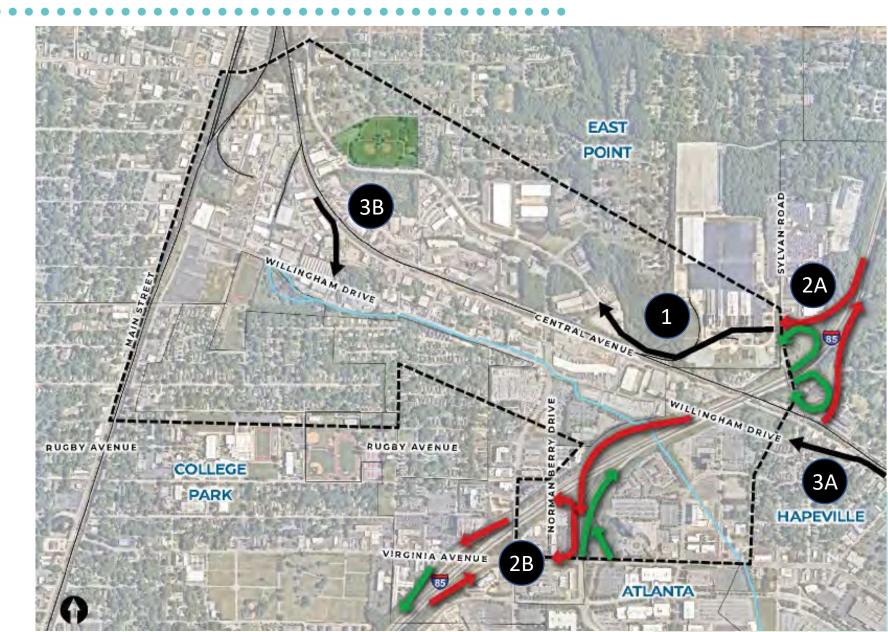


- Providing views and access to the creek
- Orienting development to the creek and trail
- Creek bank restoration/ restabilization
- Creekside trail with environmental education
- Tree-planting

## Draft Transportation Projects and Ideas



- 1. Sylvan Road Connector
  - Feasibility Study
  - Public/private
- 2A. Sylvan Road Interchange 2B. Virginia Ave Interchanges
  - Interstate access study
  - Improve access and connectivity
- 3A. Willingham/Central 3B. Central Ave/Elm St
  - Reroute to Willingham Drive
  - Central Ave maintains local access - Improve safety
- 4. Safe Rail Crossing Study - Intersections along Central Ave
- 5. Improve MARTA Bus Stops



### Draft Transportation Projects and Ideas Sylvan Road at Central Avenue Consideration





Existing conditions: Two intersections, rail crossing, interstate ramps Example roundabout: Sandersville, GA

# Implementation

## WILLINGHAM CORRIDOR

#### **Greenspace and Trails**

- Headwaters Nature Center/Park Expansion
- Headwaters Trail First Phase
- Headwaters Trail Study

#### **Economic Development**

- Establish Headwaters Creative Hub
- Expand or Create a Tax Allocation District (TAD)
- Conduct Brownfield Assessment of Catalytic Sites

#### **Placemaking and Programming**

- Public Art/MARTA Bridge and Wall Mural
- Organize Streets Alive Willingham Drive
- Organize Flint River Festival

#### Land Use and Development

- Zoning Changes/Revisions to Support Redevelopment

#### **Transportation**

- Sylvan Road Connector Feasibility
- Interchange Access Study
- Safe Rail Crossing Study
- Willingham Drive/Central Avenue Routing
- Improve MARTA Bus Stops

#### **Organization**

- Create a Willingham Corridor Task Force



# Thank you!

Jon Tuley, Project Manager jon.tuley@kimley-horn.com